

Benefits of Property Investment



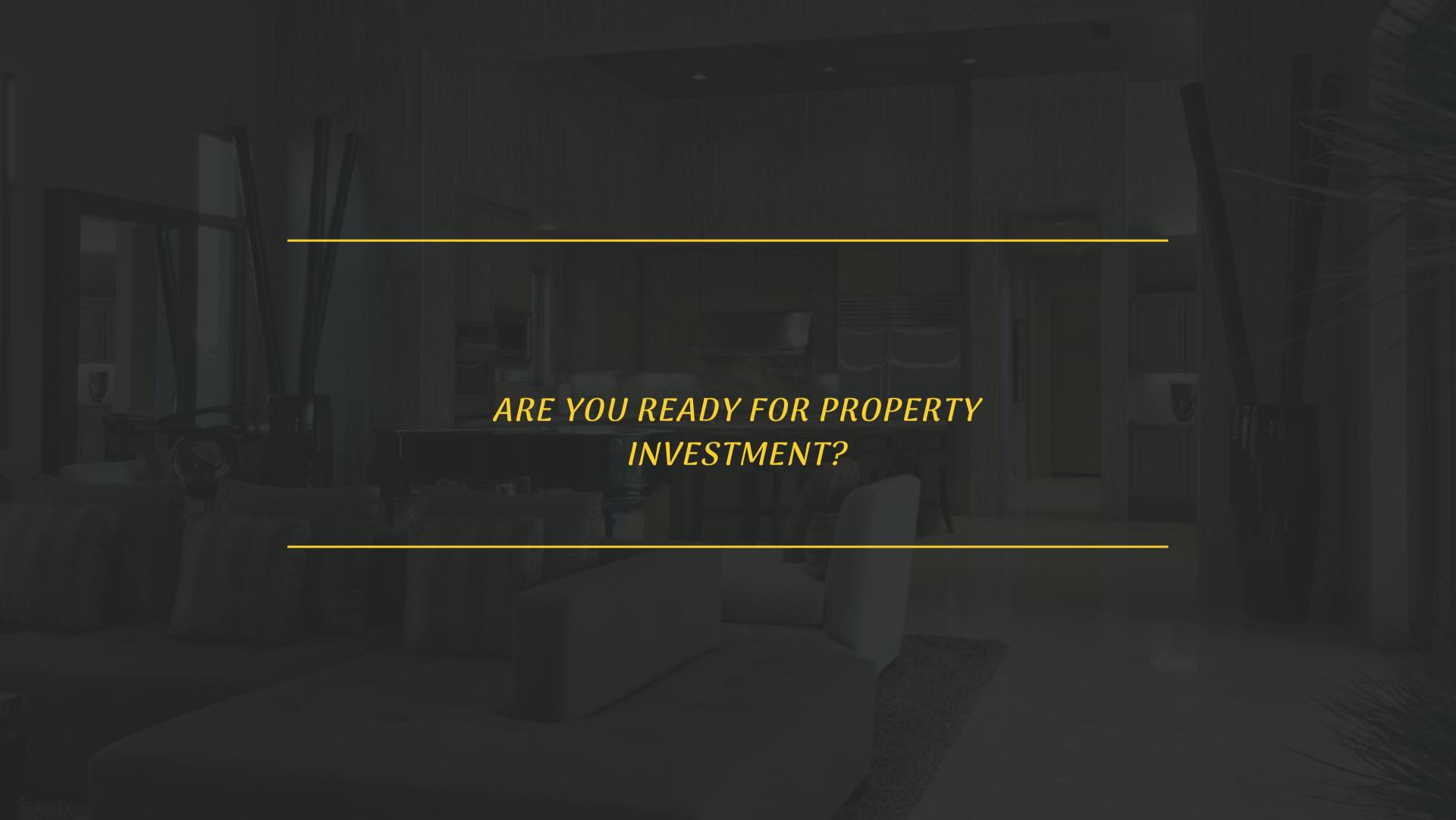
Passive Income



Growth Potential



Stability



SINGLE LET PROJECT 2 BEDROOM TERRACED HOUSE CHESTERFIELD

Details

Building type 2 Be	edroom Terraced House
Construction Type	Standard
Tenure	Freehold
Heating Type	Gas Central
Reason of Sale	No reason
Occupier	Empty
Refurbishment	Minor

Numbers

Purchase Price	£95 000
Purchase Price	£95 000

Refurbishment £20 000

Done Up Value (DUV) £138 000

Rent £775

ROE 20%

YIELD 9.8%

TOTAL INVESTMENT COST (BTL) ~£50 000

Sourcing Fee £4 000

Project Management Fee £4 000

Refurb

- Skimming
- Painting
- Flooring
- Bathroom
- Certificates
- Decorating
- Windows replacement x3
- Roof repair

2 Bedroom Terraced House Chesterfield

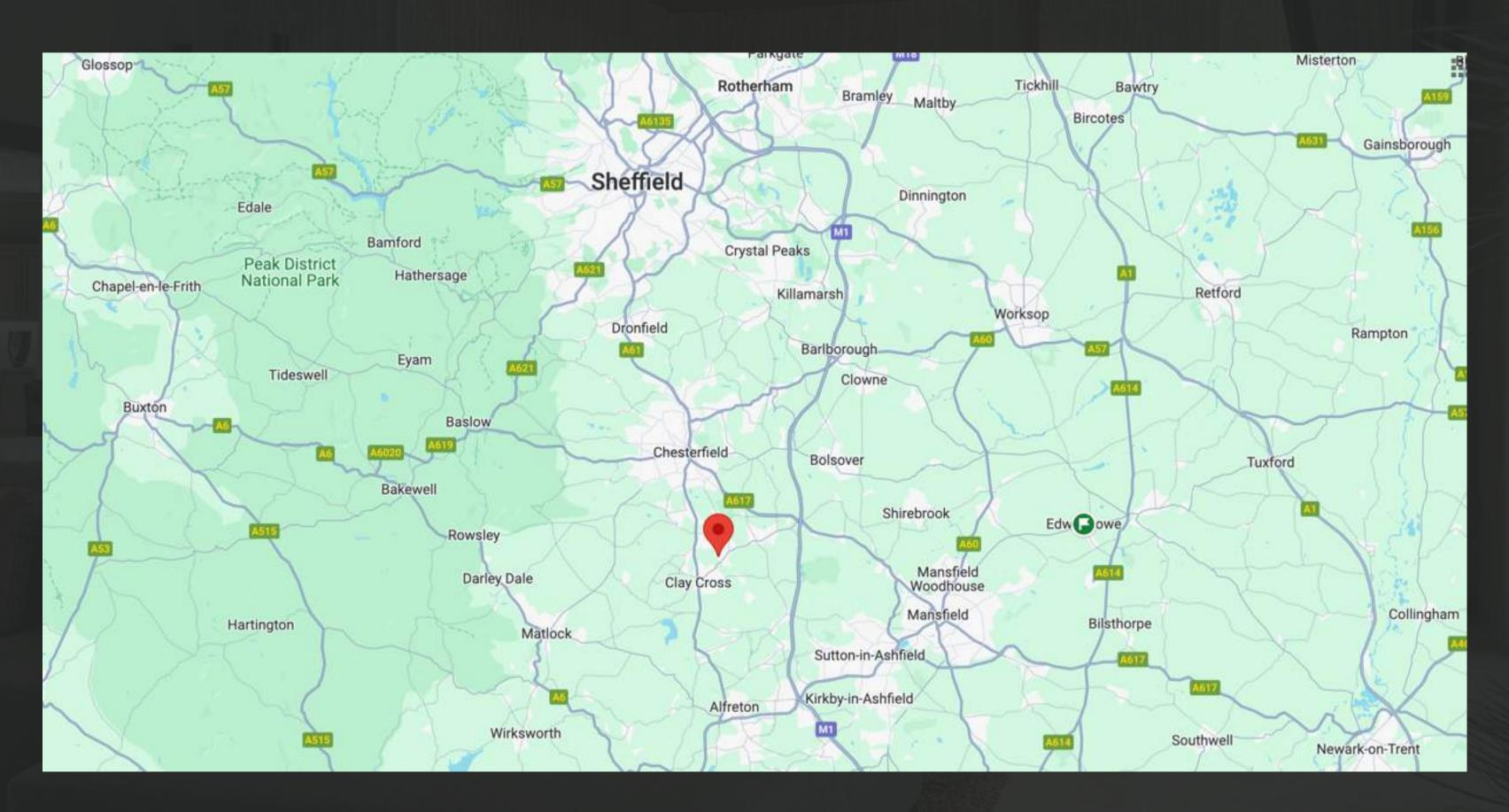
PP £95 000

Chesterfield is a market town and unparished area in the
Borough of Chesterfield, Derbyshire, England, 24 miles north of
Derby and 11 miles south of Sheffield at the confluence of the
River Rother and River Hipper. Its borough, including
Whittington, Brimington and Staveley, had a population of
103,801 in 2011.

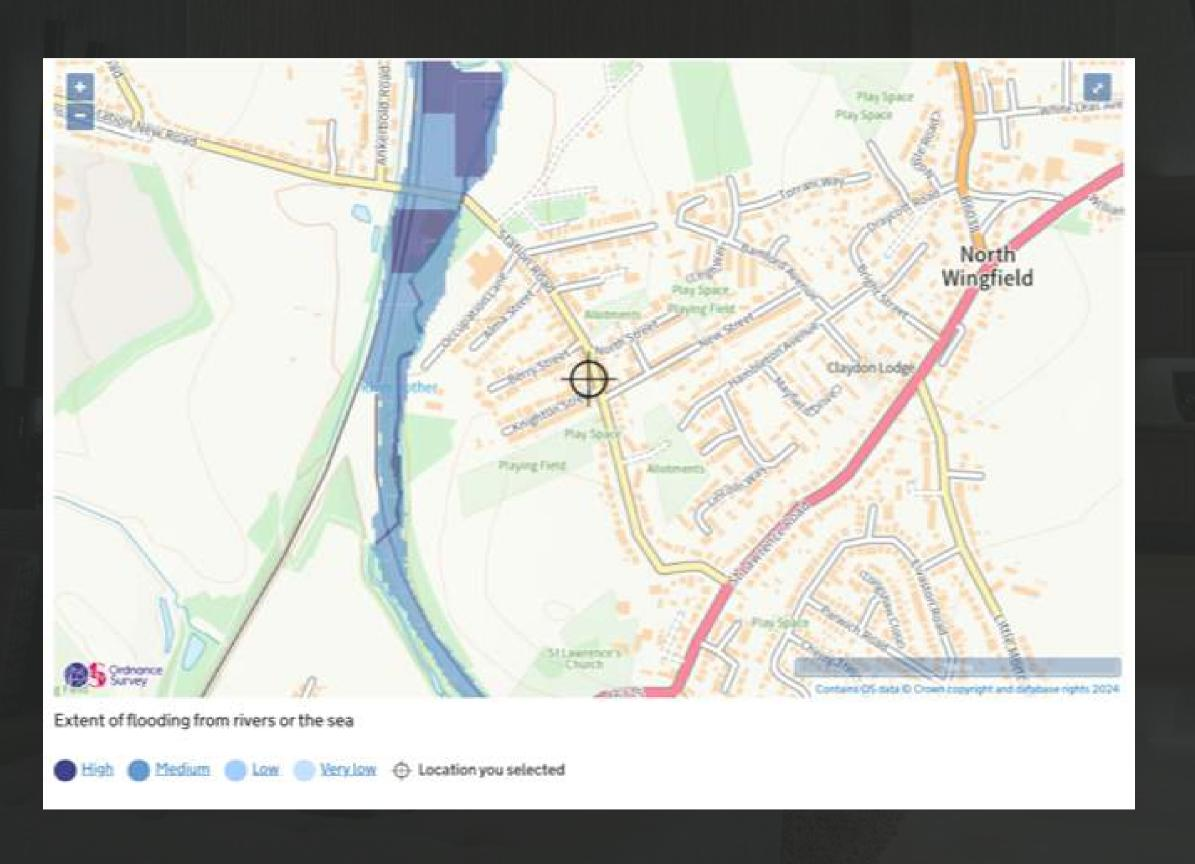
In the last 30 years the economy around Chesterfield has undergone major change. The employment base has moved from the primary and secondary sectors towards the tertiary.



Location



Flood



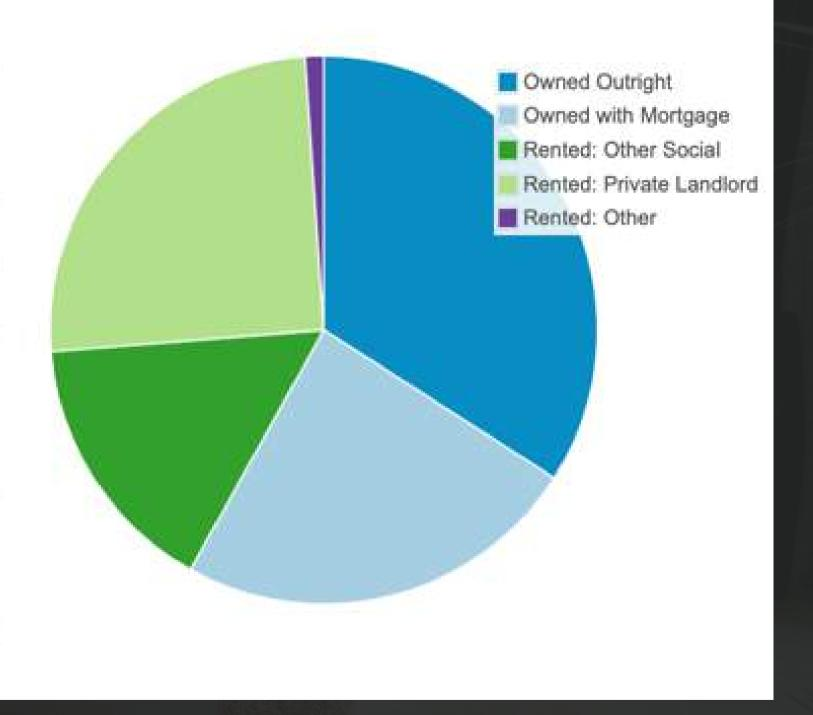
Bus / Train

NEARBY BUS STOPS		Today
The closest bus stop is Berry Street and it's only	0.03 miles away from Station Road.	
Berry Street	Walking Time	
0.03MILES	0.6 MINUTES	
New Street	Walking Time	
0.05MILES	1 MINUTES	
Allotments	Walking Time	
0.11 MILES	2.2 MINUTES	
John Street	Walking Time	
0.12MILES	2.4 MINUTES	
Blue Bell Inn	Walking Time	
0.21 MILES	4.2 MINUTES	

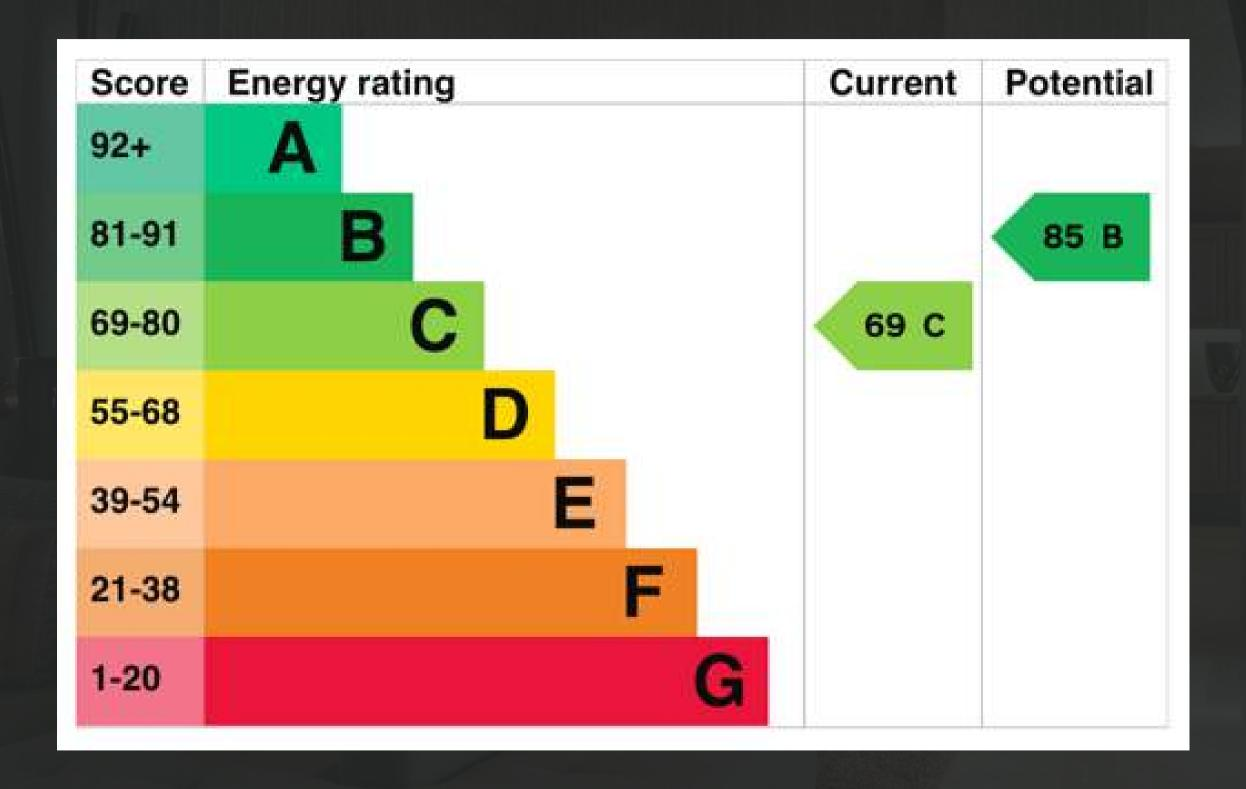
NEARBY TRAIN STATIONS	Today
The closest train station is Chesterfield Rail St	ation and it's only 4.16 miles away from Station Road.
Chesterfield Rail Station	Walking Time
4.16 MILES	83.2 MINUTES
Alfreton Rail Station	Walking Time
5.58 MILES	111.5 MINUTES
Matlock Rail Station	Walking Time
7.28 MILES	145.6 MINUTES
Matlock Bath Rail Station	Walking Time
7.73 MILES	154.7 MINUTES
Sutton Parkway Rail Station	Walking Time
7.74 MILES	154.8 MINUTES

Housing

Housing Tenure	
Owned Outright	61
Owned with Mortgage	43
Shared Ownership	0
Rented: From Council	0
Rented: Other Social	28
Rented: Private Landlord inc. letting agents	45
Rented: Other	2
Rent Free	0
Total	179



EPC



SCHOOLS

NEA	REST SCHOOLS (1)	
9	North Wingfield Primary and Nursery Academy State School Rating: N/A	0.6 miles
S	Tupton Hall School State School Ofsted: Good	0.6 miles
8	Sharley Park Community Primary School State School Ofsted: Good	1.1 miles
Ø	Tupton Primary and Nursery Academy State School Rating: N/A	0.9 miles

Pictures






































Sold House Prices

7, Knighton Street, North Wingfield, Chesterfield, Derbyshire S42 5JA

2 bed, terraced

£142,000	26 Oct 2022	Freehold
£105,000	3 Mar 2020	Freehold
£70,000	29 Nov 2018	Freehold



57, St Lawrence Road, North Wingfield, Chesterfield, Derbyshire S42 5LJ

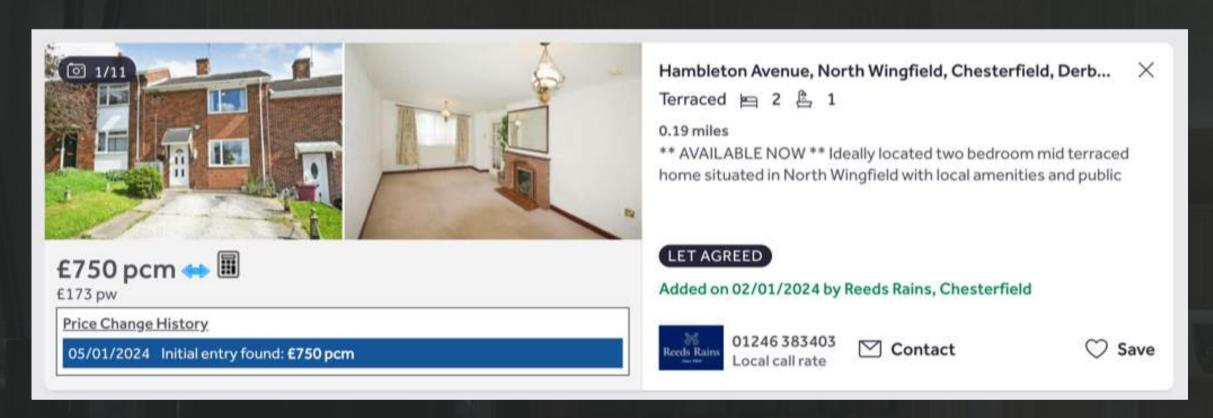
2 bed, terraced

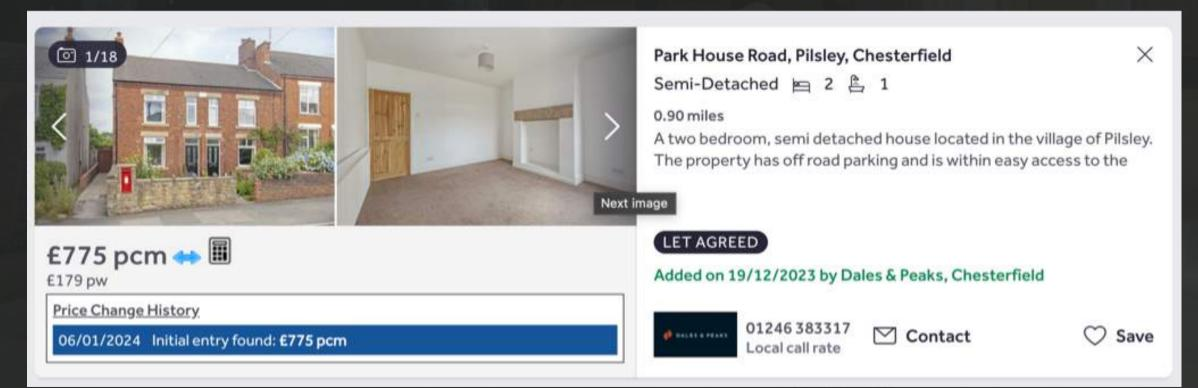
€135,000 21 Jul 2023 Freehold €103,000 26 Jan 2021 Freehold

No other historical records



Rental Prices





DO YOU NEED MORE DETAILS? TALK TO OUR TEAM!

About property

MAREK KMIOTEK

• Tel: +44 7534 878 739

• E-mail: marek.kmiotek@sellhousewithus.com

About process

MAREK KMIOTEK

• Tel: +44 7534 878 739

• E-mail: marek.kmiotek@sellhousewithus.com



